Bay Historic District	
Name of Property	

St. John, Virgin Islands
County and State

HISTORIC DISTRICT DATA SHEET

Key to Location of Resources - LCS/ASMIS ID #s

Caneel Bay Historic District - Note there are no LCS Numbers associated with this property currently

CONTRIBUTIN' G RESOURCES

RESOURCE NAME	LCS/ ASMIS ID	NR PROPERTY TYPE	DATE Original Construction, Renovation Dates	РНОТО#
BUILDINGS - 71	30001 5	•		
Little Caneel Beach - Rooms 1-2		Building	1969, 1988	1
Little Caneel Beach - Rooms 3-4		Building	1969, 1988	1
Little Caneel Beach - Rooms 5-6, 8-12		Building	ca. 1957, 1988	1
Little Caneel Beach - Rooms 13		Building	ca. 1957, 1988	1.
Main Building		Building	1957-1959, 1966, 1969, 1982-1983	2
Dive Shop		Building	ca. 1963	3
Caneel Beach - Rooms 14-17		Building	1969, 1986	4
Caneel Beach - Rooms 18-21		Building	1969, 1986	4
Caneel Beach - Rooms 22-25		Building	1969, 1986	4
Caneel Beach - Rooms 30-35, 40-45		Building	1969, 1986	5
Caneel Beach - Rooms 36-39, 46-49		Building	1969, 1986	5
Caneel Beach - Rooms 26-29		Building	1969, 1986	4
Cottage Point - Rooms 50-51		Building	1963, 1986	6
Cottage Point - Rooms 52-53		Building	1963, 1986	6
Cottage Point - Rooms 54-55		Building	1963, 1986	6
Cottage Point - Rooms 56-57		Building	1963, 1986	6

Bay	Histo	ric	Dist	rict

Name of Property

Cottage Point - Rooms 58-60	Building	1963, 1986	6
Cottage Point - Rooms 61-63	Building	1963, 1986	6
Paradise Beach - Rooms 64-66	Building	1963, 1986	7
Cottage 7 - Rooms 7A-7F	Building	1962, 1987	8, 9
Scott Beach - Rooms 67-70	Building	1960, 1987	10
Scott Beach - Rooms 71-74	Building	1960, 1987	10
Scott Beach - Rooms 75-78	Building	1960, 1987	10
Scott Beach - Rooms 79-82	Building	1960, 1987	10
Scott Beach - Rooms 83-86	Building	1960, 1987	10
Turtle Bay Beach - Rooms 87-98	Building	1960, 1985	11
Turtle Bay Estate House - Rooms 99-100	Building	ca. 1950-53, ca. 1961	
Turtle Bay Estate House	Building	ca. 1950-52, ca. 1961, 1967, 1995- 1996	12-14
Turtle Bay Estate House - Rooms 101-102	Building	ca. 1950-53, ca. 1961	
Turtle Bay Estate House Servants' Quarters	Building	ca. 1950-52, ca. 1961	
Hawksnest Beach - Rooms 106-109, 118-121	Building	1967, 1985, 1988	15
Hawksnest Beach - Rooms 110-113, 122-125	Building	1967, 1985, 1988	15
Hawksnest Beach - Rooms 114-117, 126-129	Building	1967, 1985, 1988	15
Tennis Pro Shop	Building	ca. 1966, 1996	16
Massage Center	Building	ca. 1966, 1996	16
Gift Shop	Building	ca. 1956-1960	17
Sugar Mill Restaurant	Building	ca. 1964-1969, 1989-1990	18
Original Manager's Cottage	Building	1961	19
Garden View - Rooms 132-133	Building	ca. 1963, 1984, 1996	20
Garden View - Rooms 134-135	Building	ca. 1963, 1984, 1996	20

D	TT' .		· ·	
Day	Histo	Inc i	JISU	псі

Name of Property

Garden View - Rooms 136-138	Building	ca. 1963, 1984, 1996	20
Garden View - Rooms 139-140	Building	ca. 1963, 1984, 1996	20
Garden View - Rooms 141-142	Building	ca. 1963, 1984, 1996	20
Courtside - Rooms 143-152	Building	ca. 1963, 1984, 1996	
Garden View - Rooms 153-163	Building	ca. 1963, 1984, 1996	20
Garden View - Rooms 164-166	Building	ca. 1963, 1984, 1996	
Fitness Center	Building	ca. 1963, 1984, 1996	
Welcome Center / North Shore Road Gate	Building	1963	
Central Storage	Building	1954	21
Ground Shop	Building	ca. 1956-60	22
Carpenter Shop 2	Building	ca. 1956-60	
Security Office	Building	ca. 1956-60	
Staff Locker Rooms	Building	1956	23
Engineering Warehouse	Building	ca. 1956-60	22
Carpenter Shop	Building	ca. 1956-60	22
Engineering Storage	Building	ca. 1956-60	
Motor Pool	Building	са. 1956-60	22
Facilities Office	Building	ca. 1956-60	22
Gift Shop Warehouse	Building	ca. 1956-60	
Staff Dining Facility	Building	ca. 1956-60	24
Employee Lounge	Building	ca. 1956-60	MANAGE SA
Uniform and Room Service Building	Building	ca. 1956-60	
Human Resources	Building	ca. 1956-60	
Laundry Building	Building	1966	
Employee Gym	Building	ca. 1956-60	25
Generator	Building	ca. 1956-60	26
Effluent Pond	Building	1954	
			

Bay Historic District Name of Property

Reverse Osmosis Plant		Building	?	
Waste Water Treatment Plant	500	Building	1968	
Mechanical Building		Building	1968	
Ice Plant		Building	ca. 1956, 1966-1967	26
SITES - 24				
Overseer's House	ASMIS No. VIIS00054.001	Site	19th C.	27-31
Factory	ASMIS No. VIIS00054.002	Site	19th C.	32-40
Animal Mill	ASMIS No. VIIS00054.003	Site	ca. 1780	41-45
Cistern #1	ASMIS No. VIIS00054.004	Site	19th C.	46
Cistern #2	ASMIS No. VIIS00054.005	Site	18.50	46
Animal Pen	ASMIS No. VIIS00054.006	Site	19th C.	47-49
Overseer's Kitchen	ASMIS No. VIIS00054.007	Site	19th C.	50-54
Servants' Quarters	ASMIS No. VIIS00054.008	Site	19th C.	55-56
Water Mill Tower	ASMIS No. VIIS00054.009	Site	19th C.	57
Warehouse	VIIS00054.010	Site	19th C.	58-59
Cancel Bay Slave Village	ASMIS No. VIIS00079	Site	19th C.	
Durloe Bay Prehistoric Site	ASMIS No. VIIS00005 & VIIS0006	Site	Prehistory	
Scott's Beach Prehistoric Site	ASMIS No. VIIS00009	Site	Prehistory	
Caneel Bay Landscape	:+:	Site	ca. 1950s-1969	
Associated Historical Feat	ure		1	
Guest Parking		Feature	ca. 1969	
Staff Parking		Feature	са. 1969	
Tennis Courts		Feature	1953, 1966-1967, 1985-1987	60
Roads		Feature	1950s-1969	

Bay Historic District	
Name of Property	

Pathways	Feature	1950s-1969	61
Beaches	Feature	Prehsitory	62
Historic Wells - 2	Feature	19 th C.	63
Drainage Swales / Canals	Feature	са. 1952	64-65
Light Standard	Feature	1963	66
Manicured Lawn	Feature	1950s-1969	
Trees	Feature	1950s-1969	67
STRUCTURES - 13			'
Caneel Bay Pier / Main Dock	Structure	ca. 1952	68
Bus Shelters - 6	Structure	1969	69
Cistern	Structure	ca. 1956	
Water Catchment Basin	Structure	ca. 1956	
Earth Dam	Structure	mid-1950s	
OBJECTS - 1	•		* * ***
	Object	ca. 1950	70

Bay Historic I	Distric
Name of Property	у

St. John, Virgin Islands
County and State

NON-CONTRIBUTING RESOURCES

RESOURCE NAME	LCS /ASMIS ID	NR PROPERTY TYPE	DATE	РНОТО#
M'Ocean Studio		Building	ca. 2001	71
Massage Cabanas		Building	Late 20th C.	72
Rock Gardens		Site	1980s?	
Croquet Lawn		Site	Late 20th C.	
Basketball Hoop		Structure	Late 20th C.	
Housekeeping Building		Building	2000	
Pool		Structure	1986	
Managing Director's Guest House		Building	1950s, ca. 2000-2002 (greatly enlarged)	
Managing Director's House		Building	1950s, ca. 2000-2002 (greatly enlarged)	
Telephone Booths - 10		Structure	1993	73



Photo 1: Little Caneel Beach Rooms (Rooms 5-12), Photo by TJC






Photo 3: Dive Shop, Photo by TJC



Photo 4: Caneel Beach Rooms (Rooms 25-22), Photo by TJC



Photo 5: Caneel Beach Rooms (Rooms 30-35, 40-45), Photo by TJC



Photo 6: Cottage Point Rooms (Rooms 50-51, 52-53) Photo by TJC



Photo 7: Paradise Beach Rooms (Rooms 64-66), Photo by TJC




Photo 8: Cottage No. 7, Main Block (Rooms 7B-7F), Photo by TJC

Caneel Ba Historic District Name of Property

Photo 9: Cottage No. 7 (Room 7A - left, Rooms 7B-7F - right), Photo by TJC




Photo 10: Scott Beach Rooms (Rooms 86-83), Photo by TJC



Photo 11: Turtle Bay Beach Rooms (Rooms 87-92, 93-98), Photo by TJC



Photo 12: Turtle Bay Estate House looking north, Photo by TJC

Cancel Bay Historic District	St. John, Virgin Islands
Name of Property	County and State
7 :4:	
- V 3	
	A
₹	a de la companya de
Fr.	** «š
i de la companya de l	4
2	

Photo 13: Turtle Bay Estate House Verandah / Ruins, Photo by TJC



aneel Bay Historic District		-		St. Jo	ohn, Virgin Islands nty and State
	MATTER STATE	\		-	,
		No. 19 and 19 an			
	No. 100 100		-		24
		= ';	-v	さ	- 57 - 10

Photo 15: Hawksnest Beach Rooms (Rooms 106-109, 118-121), Photo by TJC

Photo 16: Massage Center (left) and Tennis Pro Shop (Right), Photo by TJC



Photo 17: Gift Shop, Photo by TJC





Photo 19: Original Manager's Cottage, Photo by TJC



Photo 20: Garden View Rooms, Photo by TJC





Photo 22: View of the courtyard created by Carpenter Shop, Engineering Warehouse, Motor Pool, Engineering Storage, and Facilities Office, Photo by TJC.



Photo 23: Staff Locker Rooms, Photo by TJC




Photo 24: Staff Dining Facility, Photo by TJC

Caneel Bay Historic District	St. John, Virgin Islands
Name of Property	County and State



Photo 25: Employee Gym, Photo by TJC

Caneel Bay Historic District	St. John, Virgin Islands
Name of Property	County and State

Photo 27: Overseer's House, west (front) elevation (ASMIS No. VIIS00054.001), Photo by TJC

Photo 28: Overseer's House, north elevation – west section (ASMIS No. VIIS00054.001), Photo by TJC $\,$