









# Potomac Park

**Arc Wall** 

# Potomac Pa2A

**Gate Walls Asymmetrical** 

# Potomac Pa2B

**Gate Walls Symmetrical** 



# **Trees Lost**

Phase 1:	14
Phase 2:	25
Total:	39
17th Street Trees Lost:	2
Walnuts Lost:	3
Sycamore Lost:	0

# Wall Lengths

Phase 1 Flood Wall: 337'-8" Phase 2 Stone Clad Walls: Same

# Post and Panel Closure Length

94'-0" Phase 2: Same

Area of Impact (Phase 2) 86,800 sq. ft.

Opportunity for Placemaking Yes



# Trees Lost

Phase 1:	1
Phase 2:	1
Total:	3
17th Street Trees Lost:	6
Walnuts Lost:	0
Sycamore Lost:	0

# Wall Lengths

Phase 1 Flood Wall: 259'-0" Phase 2 Stone Clad Walls: 263'-3"

# Post and Panel Closure Length

108'-6" Phase 1: Phase 2: Same

Area of Impact (Phase 2): 112,770 sq. ft.

Opportunity for Placemaking: Yes



Trees Lost		
	Phase 1:	1
	Phase 2:	2
	Total:	4
	17th Street Trees Lost:	6
	Walnuts Lost:	(
	Sycamore Lost:	(

# Wall Lengths

Phase 1 Flood Wall: 282'-0" Phase 2 Stone Clad Walls:

# Post and Panel Closure Length

111'-0" Phase 1 158'-0" Phase 2:

Area of Impact (Phase 2): 107,150 sq. ft.

Opportunity for Placemaking: Yes

**Olin**Partnership









# **Constitution Garden Walls**

# Potomac Park Potom

**Land Bridge** 

# Potomac Paris

**Culvert/Jersey Barriers** 



## Trees Lost

Phase 1:	18
Phase 2:	63
Total:	81
17th Street Trees Lost:	1
Walnuts Lost:	0
Sycamore Lost:	0

# Wall Lengths

Phase 1 Flood Wall: Phase 2 Stone Clad Walls: 745'-6"

# Post and Panel Closure Length

101'-9" Phase 1 Phase 2:

(+ add'l 110'-0" Jersey Barrier Closure)

98,140 sq. ft. Area of Impact (Phase 2):

Opportunity for Placemaking: Yes



# Trees Lost

Phase 1:	n/a
Phase 2:	n/a
Total:	102
17th Street Trees Lost:	18
Walnuts Lost:	2
Sycamore Lost:	1

# Wall Lengths

Phase 1 Flood Wall: n/a Phase 2 Stone Clad Walls: n/a

## Post and Panel Closure Length

n/a Phase 2:

Area of Impact (Phase 2): 239,750 sq. ft.

Opportunity for Placemaking: No



# Trees Lost

Phase 1:	n/a
Phase 2:	n/a
Total:	19
17th Street Trees Lost:	0
Walnuts Lost:	0
Sycamore Lost:	0

# Wall Lengths

Phase 1 Flood Wall: 779'-7" (Jersey Barriers/ Stacked Culverts) Phase 2 Stone Clad Walls:

## Post and Panel Closure Length

n/a Phase 1 Phase 2:

24,312 sq. ft. Area of Impact (Phase 2):

Opportunity for Placemaking:


**Olin**Partnership Potomac Park Levee Project



















# **Arc Wall**

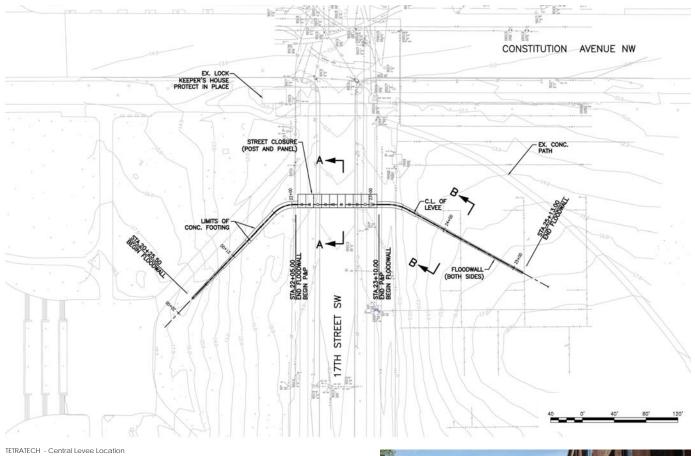
















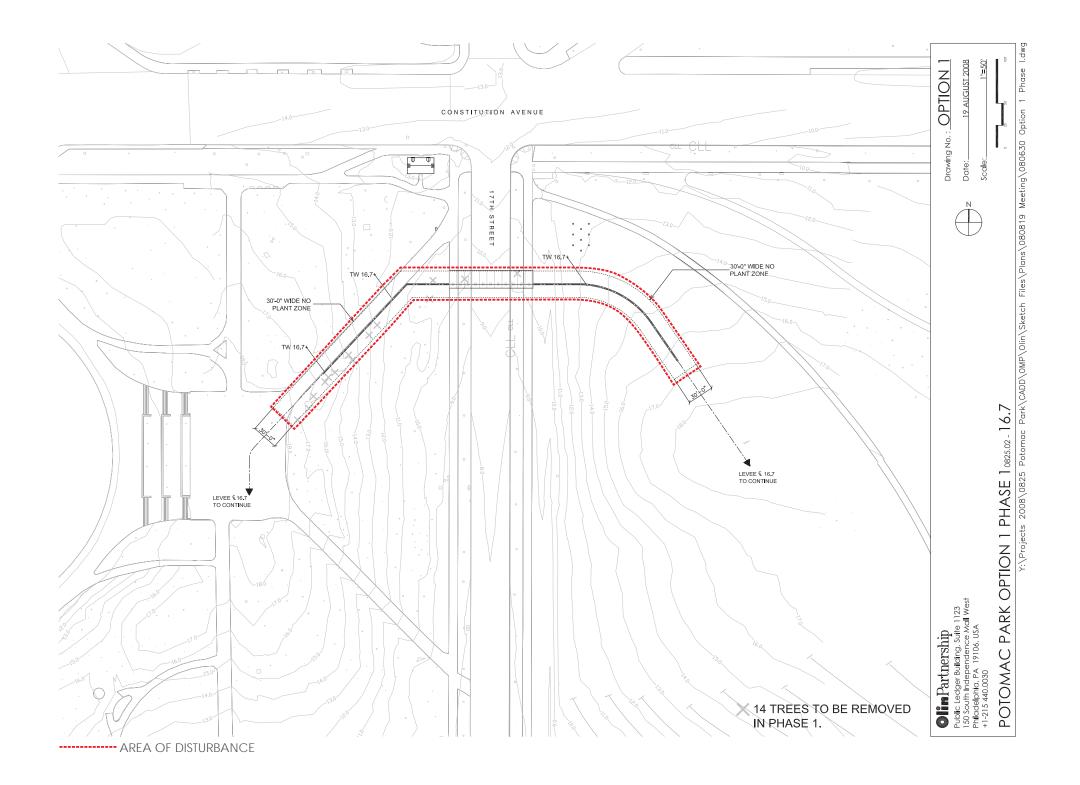










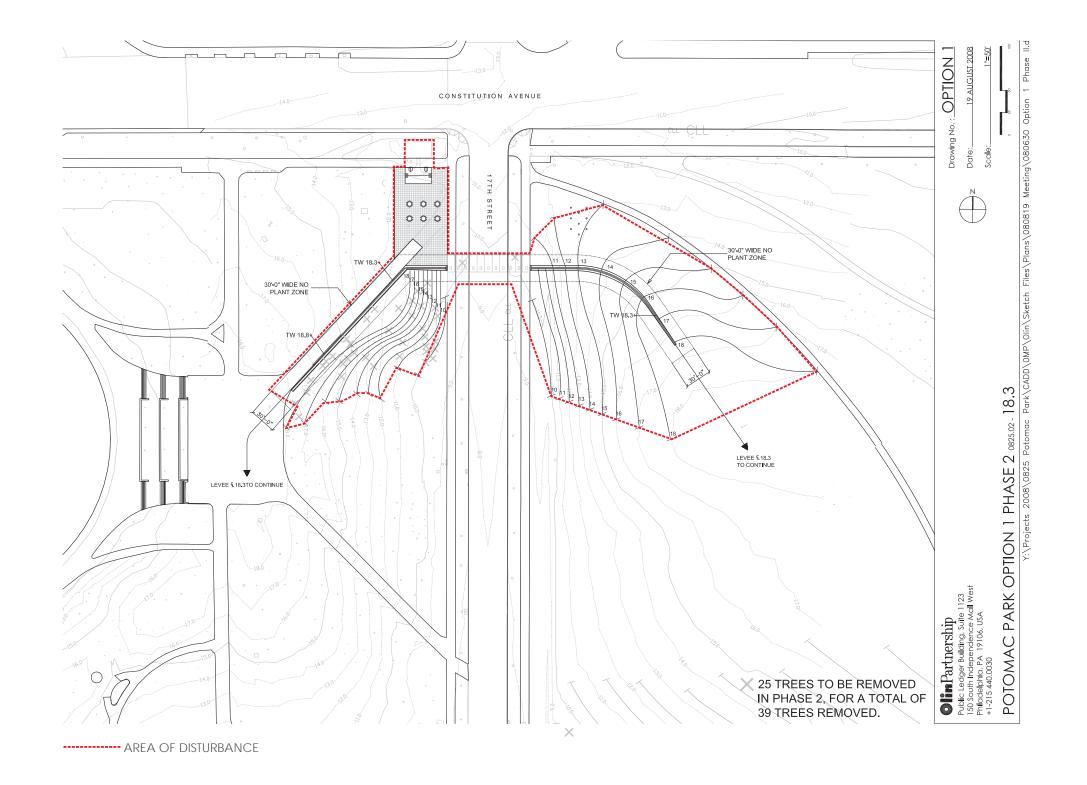










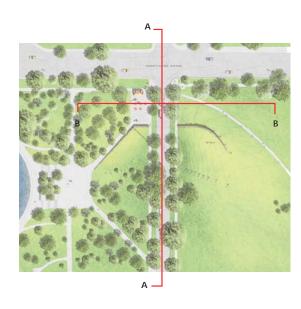






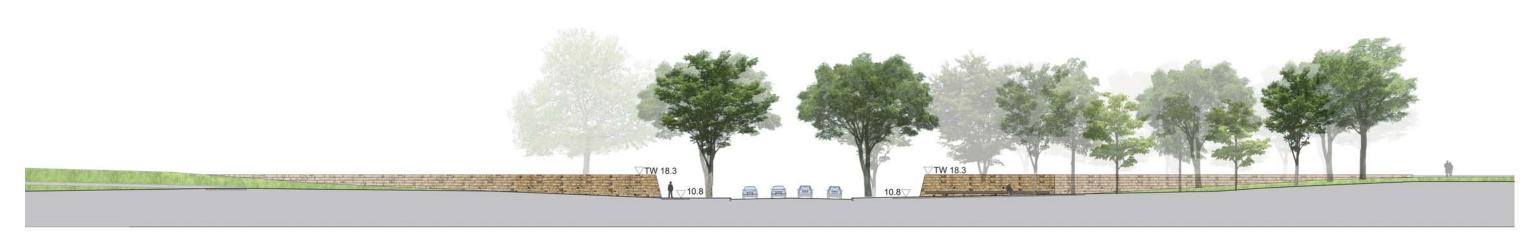








Section A



Section B














17th Street Looking South






























# Potomac Par2A


**Asymmetric Gate Walls** 











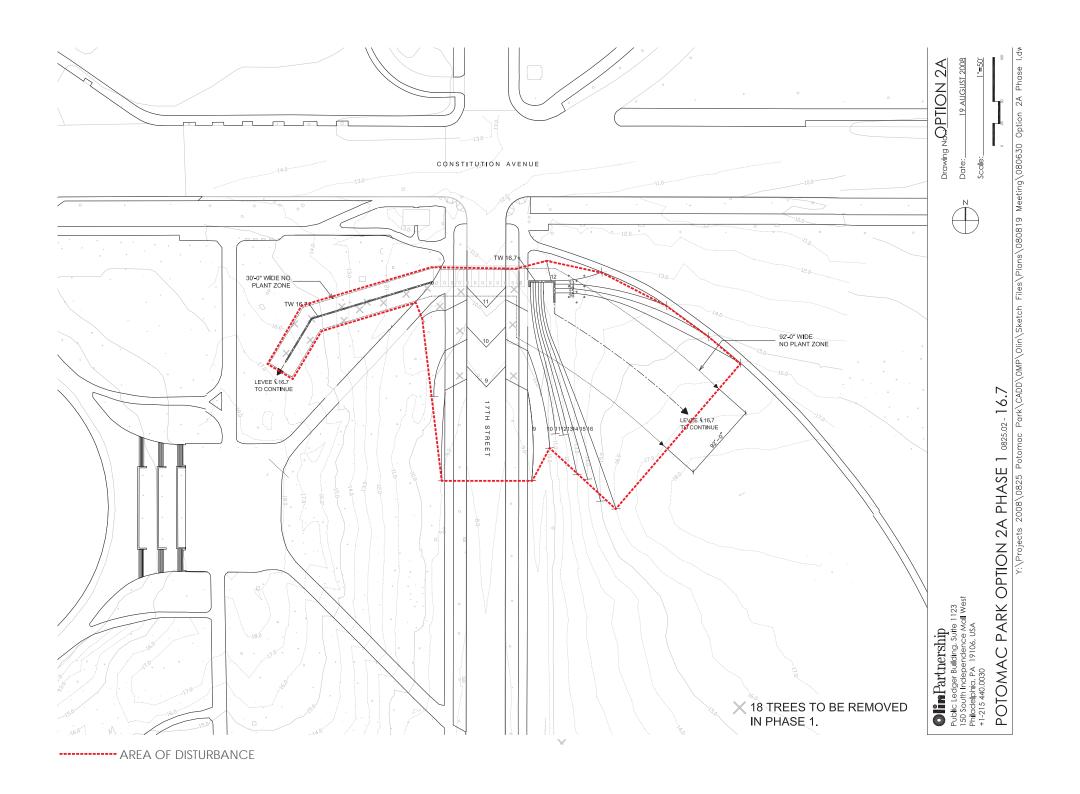










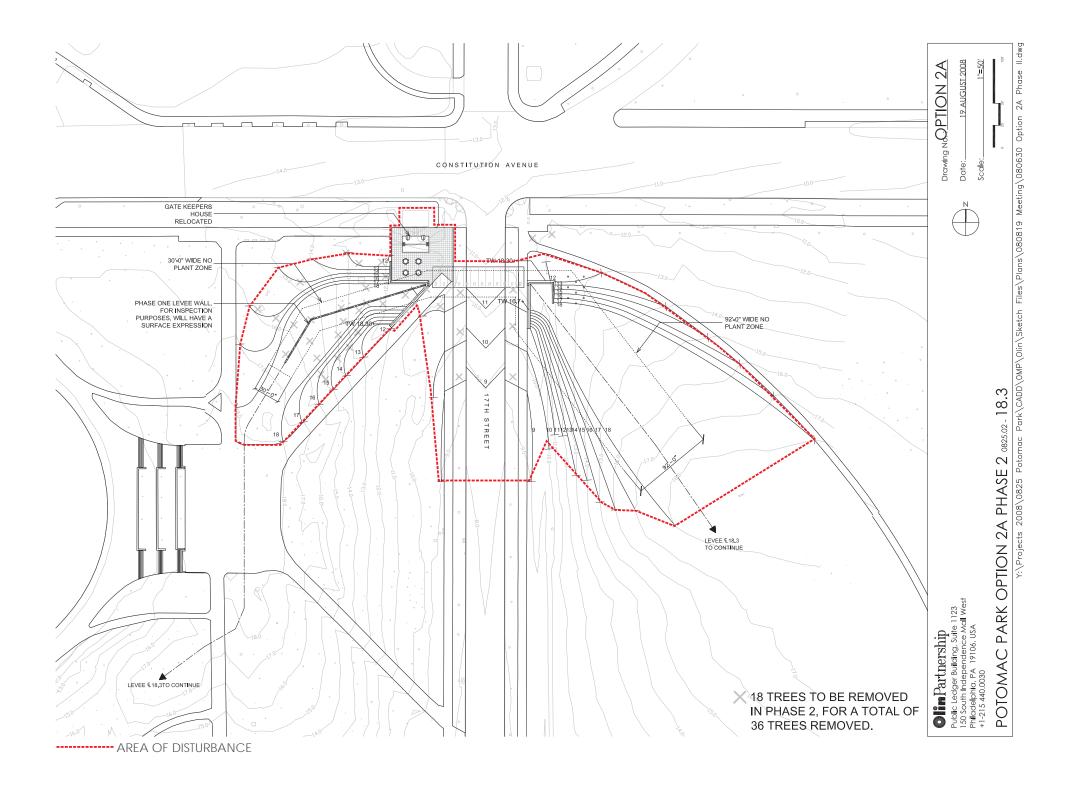










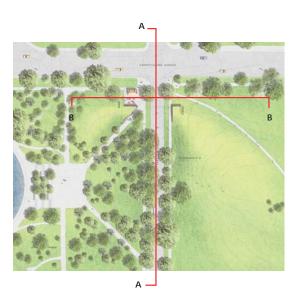














Section A



Section B































Street View North Along 17th Street

**Olin**Partnership

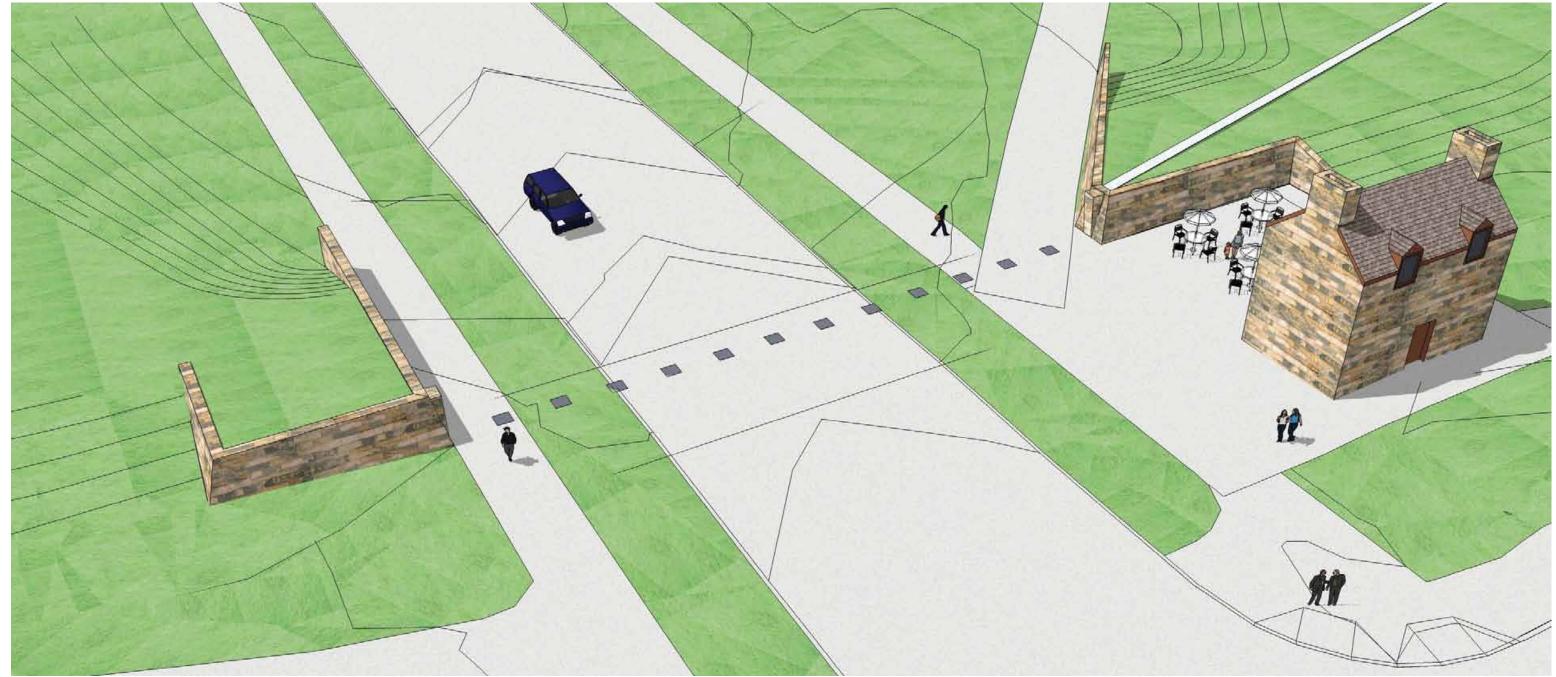








Street View West Along Constitution Avenue



Aerial Oblique - Post and Panel Down

Potomac Park Levee Project

Olin Partnership















































# Potomac Par 2B Symmetric Gate Walls



















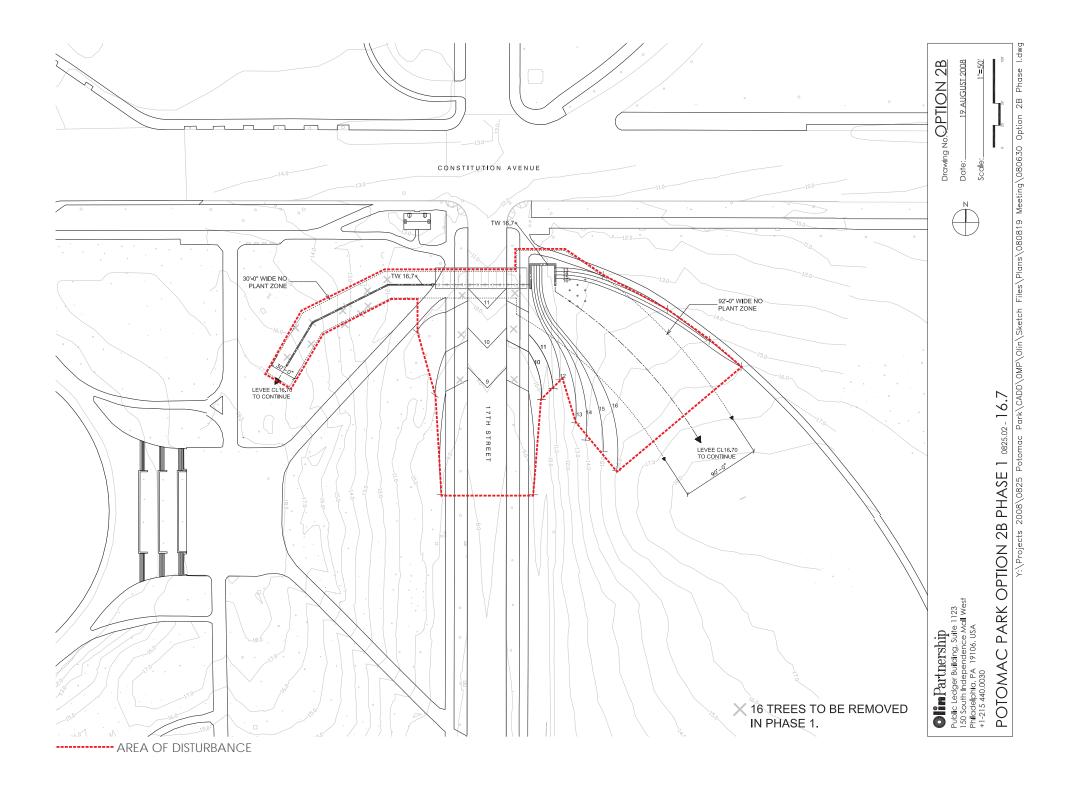








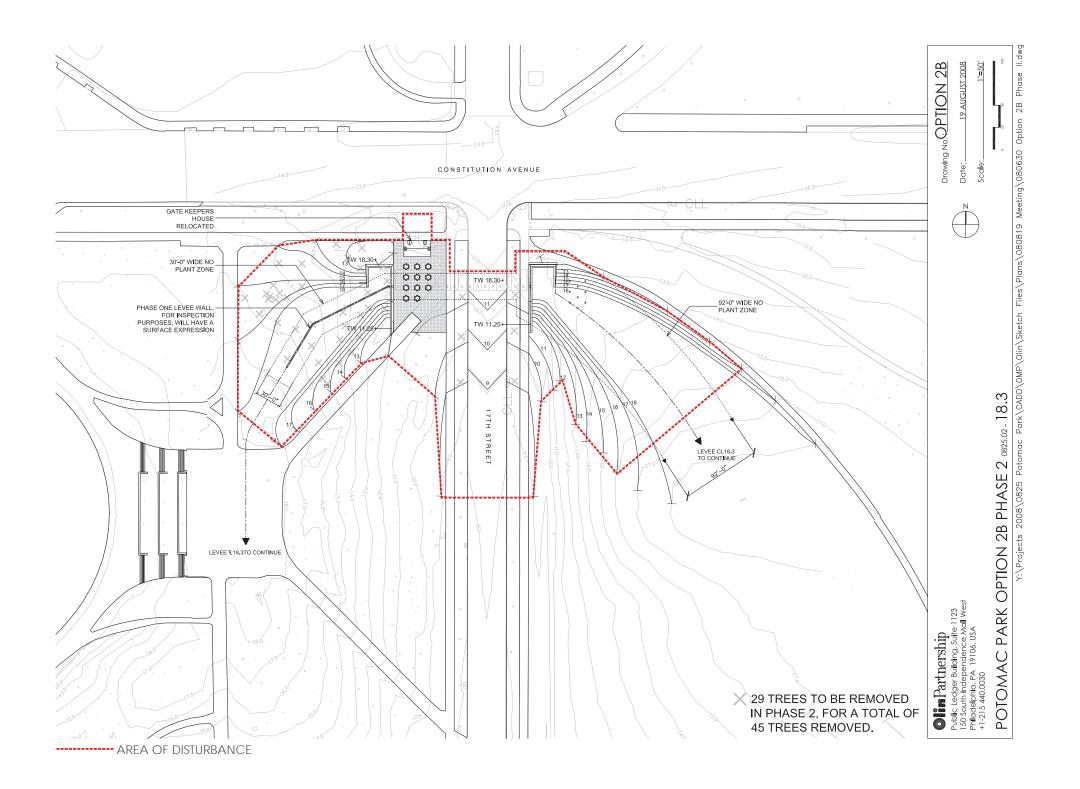










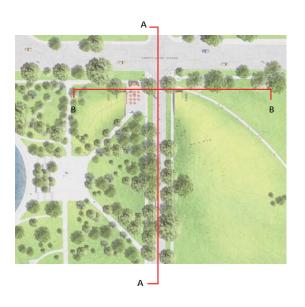






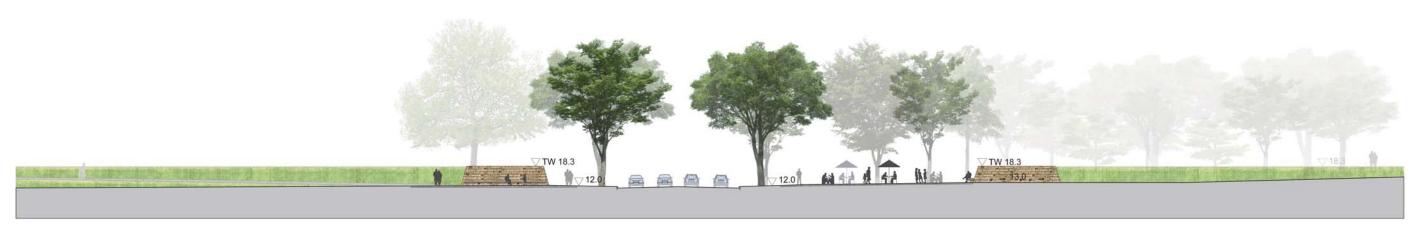








Section A



Section B
























Street View North Along 17th Street

Potomac Park Levee Project

**Olin**Partnership









Street View West Along 17th Street




Aerial Oblique - Post and Panel Down



























## Potomac Park, 5

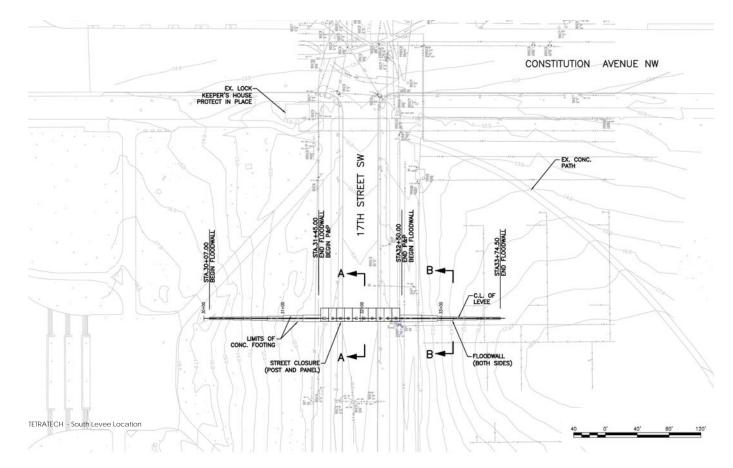
**Constitution Garden Walls** 











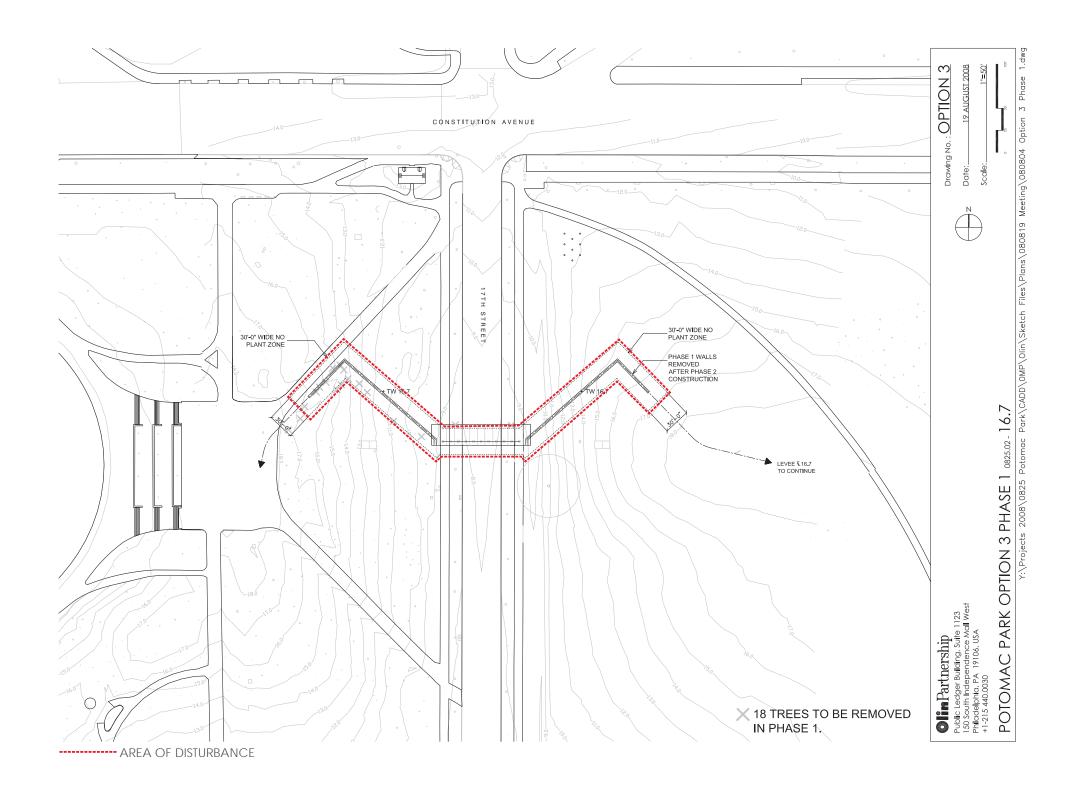










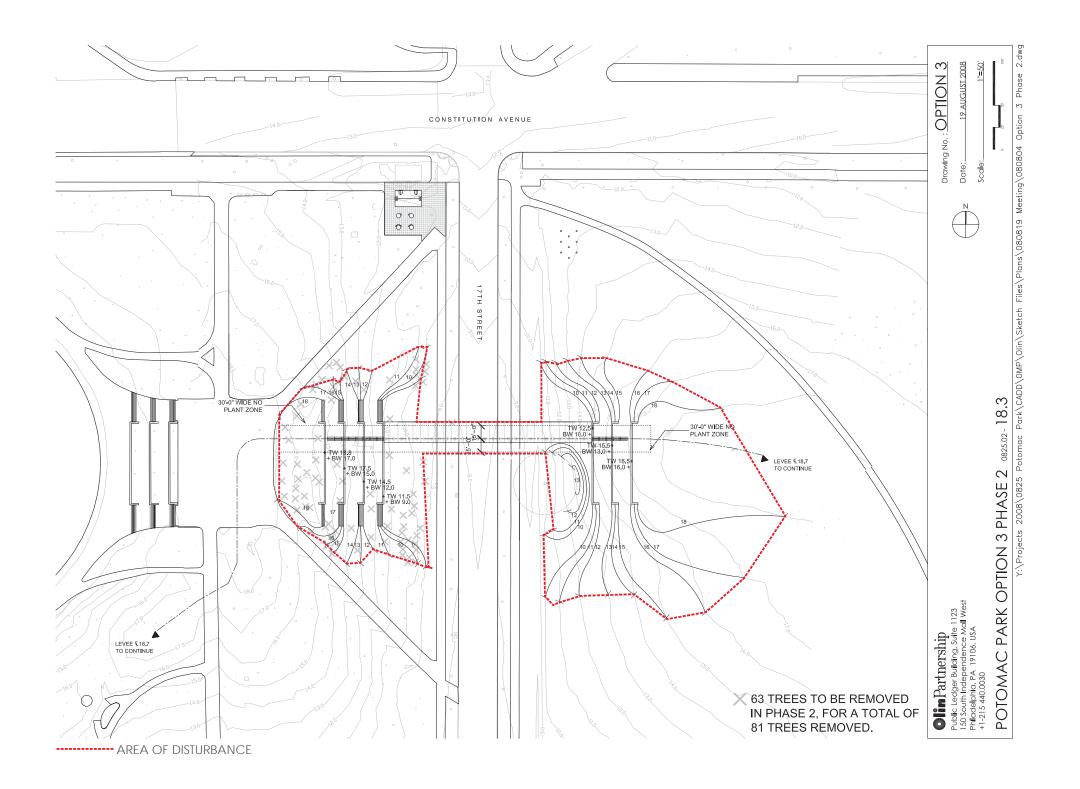










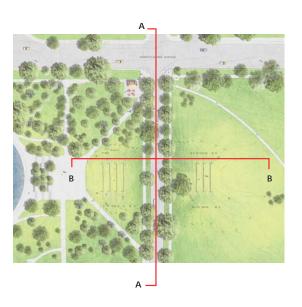














Section A



Section B
















17th Street Looking South at Constitution Avenue




























## Potomac Park4 Land Bridge











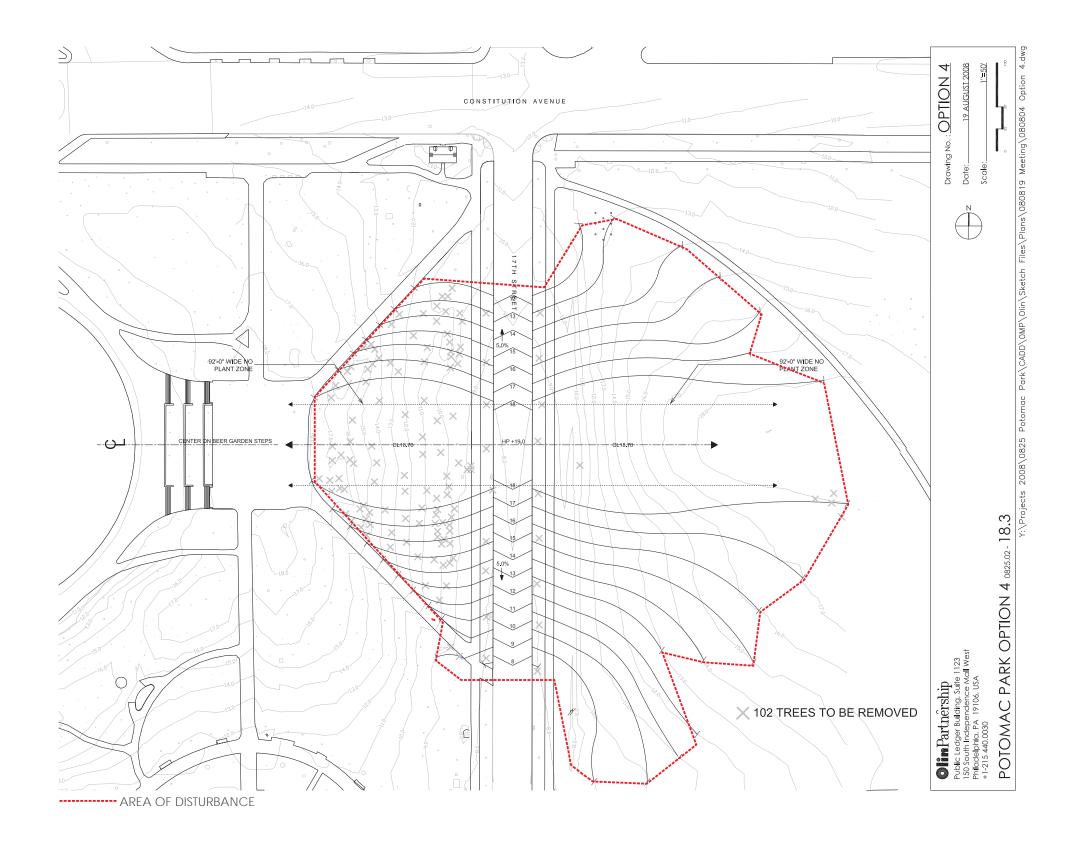






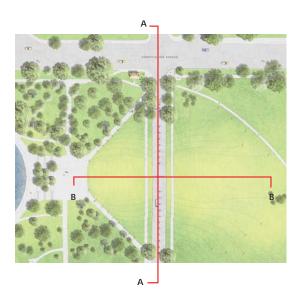






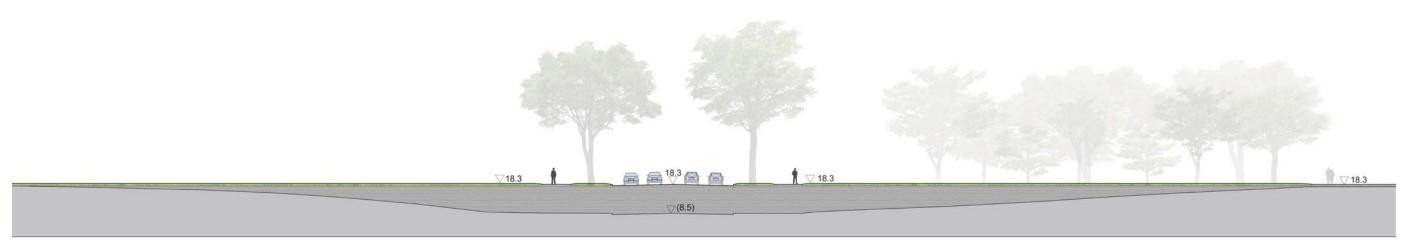


**Olin**Partnership





Section A



Section B







**Olin**Partnership



17th Street Looking South at Constitution Avenue




17th Street Looking South at Constitution Avenue


























## Potomac Parson Culvert/Jersey Barriers









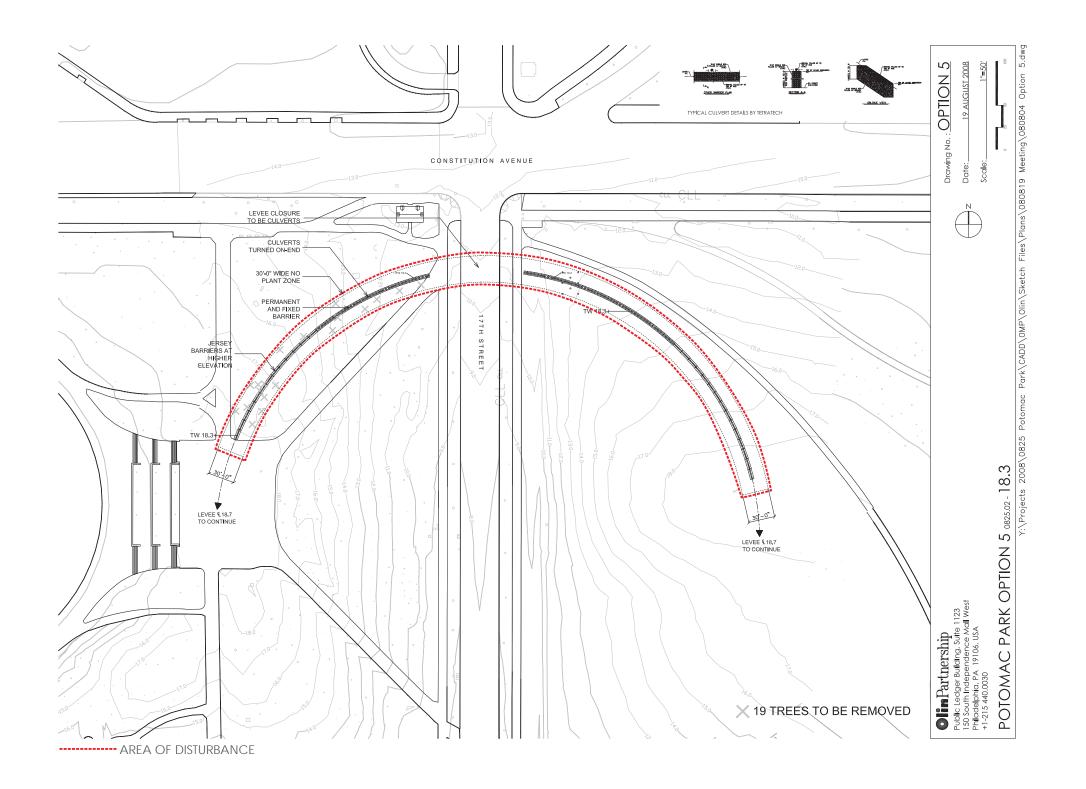






















17th Street Looking South at Constitution Avenue



17th Street Looking South at Constitution Avenue





1810

















Thesegment of Constitution Avenue west of Pennsylvania Avenue was once the Washington Canal.

Construction on the canal, which was part of Pierre L'Enfant's original plan for the city, began in 1810. Tiber Creek was transformed into the Washington Canal, which ran along what is today Constitution Avenue, eventually working its way towards the U.S. Capitol. It is believed that early city plans called for an extensive network of canals snaking through the Northeast corridor of the United States. In 1872 the canal was filled in; it had become common for Washington residents to throw their garbage into it and the unsanitary conditions became a health concern. Additionally, plans for an extensive canal system were abandoned around this time in favor of a railroad system that would connect Washington to the West. These plans were not successful; after completion of the B&O Railroad, city officials abandoned their plans for a rail system. The canal was filled and paved over.







**Olin**Partnership

