
National Park Service – Joshua Tree National Park (NPS-JOTR) is proposing to relocate 12 Joshua Joshua trees (*Yucca brevifolia*) from the Barker Dam parking lot medians to the area immediately south of the parking lot (denoted in white below). NPS-JOTR is providing information about these trees below to assist in your review of the potential effects of the project.



TreeID	Location	Height (cm)	Height (ft)	#Sprouts	Notes
1	East Island	196	6.4	1	
2	East Island	223	7.3	0	
3	East Island	410	13.5	0	
4	East Island	272	8.9	0	
5	East Island	319	10.5	4	2.2 meters wide
6	East Island	198	6.5	0	growing within creosote bush
7	East Island	129	4.2	0	
8	West Island	551	18.1	1	
9	West Island	596	19.6	0	
10	West Island	537	17.6	0	
11	West Island	116	3.8	0	
12	West Island	70	2.3	0	


TreeID	Location	Height (cm)	Height (ft)	#Sprouts	Notes
1	East Island	196	6.4	1	



TreeID	Location	Height (cm)	Height (ft)	#Sprouts	Notes
2	East Island	223	7.3	0	




TreeID	Location	Height (cm)	Height (ft)	#Sprouts	Notes
3	East Island	410	13.5	0	



TreeID	Location	Height (cm)	Height (ft)	#Sprouts	Notes
4	East Island	272	8.9	0	



TreelD	Location	Height (cm)	Height (ft)	#Sprouts	Notes
5	East Island	319	10.5	4	2.2 meters wide



TreelD	Location	Height (cm)	Height (ft)	#Sprouts	Notes
6	East Island	198	6.5	0	growing within creosote bush



TreeID	Location	Height (cm)	Height (ft)	#Sprouts	Notes
7	East Island	129	4.2	0	



TreelD	Location	Height (cm)	Height (ft)	#Sprouts	Notes
8	West Island	551	18.1	1	




TreeID	Location	Height (cm)	Height (ft)	#Sprouts	Notes
9	West Island	596	19.6	0	



TreeID	Location	Height (cm)	Height (ft)	#Sprouts	Notes
10	West Island	537	17.6	0	



TreeID	Location	Height (cm)	Height (ft)	#Sprouts	Notes
11	West Island	116	3.8	0	



TreeID	Location	Height (cm)	Height (ft)	#Sprouts	Notes
12	West Island	70	2.3	0	

