Cape Hatteras National Seashore Annual Law Enforcement Report 2010



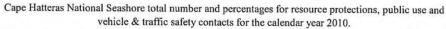
Ramp 70 on Ocracoke Island, Saturday, May 29, 2010

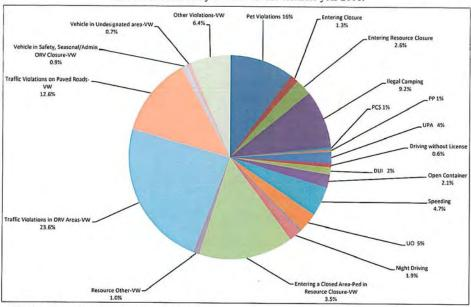
National Park Service Cape Hatteras National Seashore 1401 National Park Drive Manteo, NC 27954

Introduction

This report summarizes law enforcement and visitor use data for Cape Hatteras National Seashore (CAHA) for calendar year 2010. The information on LE contacts is based on weekly reports prepared by each ranger district and includes citations, written warnings, and verbal warnings issued for resource protection violations and vehicle and traffic safety violations. There was increased emphasis in 2010 on documenting verbal warnings, compared to prior years, in order to more accurately represent the total number and kinds of contacts.

2010 LE Contacts by Violation Type





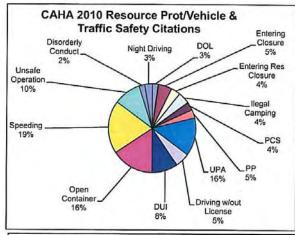
Written Warnings/Citations/Verbal Warnings

Pet Violations	495
Entering Closure	62
Entering Resource Closure	126
Ilegal Camping	443
Possession of Controlled Substances (PCS)	17
Possession of Paraphernalia (PP)	17
Underage Possession of Alcohol (UPA)	91
Driving without License	29
Driving Under the Influence (DUI)	54
Open Container	103
Speeding	227
Unsafe Operation (UO)	151
Disorderly Conduct	12
Night Driving	94
Misc. Alcohol-VW	730
Resource Other-VW	47
Traffic Violations in ORV Areas-VW	1140
Traffic Violations on Paved Roads-VW	611
Vehicle in Safety, Seasonal/Admin ORV Closure	42
Vehicle in Undesignated area-VW	34
Other Violations-VW	309
TOTAL	4834

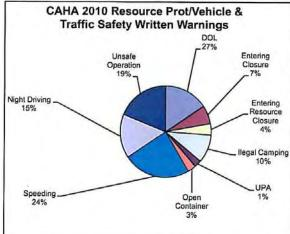
2010 LE Contacts by Enforcement Level

ENFORCEMENT CAHA 2010 Resource Protection/Vehicle & Traffic Safety Total Violator Contacts

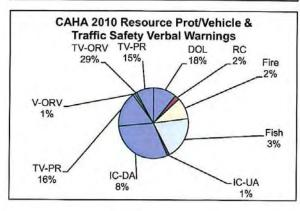
The three diagrams below represent the total number and percentages of resource protection, public use and vehicle & traffic safety violator contacts documented at CAHA for calendar 2010. They are identified by citations, written warnings and verbal warnings.



Citations		
Pet Violations (DOL)		12
Entering Closure		29
Entering Res Closure		19
Hegal Camping		24
Possession of Controlled Substances (PCS)		17
Possession of Paraphernalia (PP)		17
Underage Possession of Alcohol (UPA)		78
Driving w/out License		29
Driving Under the Influence (DUI)		54
Open Container		88
Speeding		107
Unsafe Operation		56
Disorderly Conduct		12
Night Driving		16
	TOTAL	558



Written Warnings		
Pet Violations (DOL)		78
Entering Closure		33
Entering Resource Closure		20
Ilegal Camping		50
Underage Possession of Alcohol (UPA)		13
Open Container		15
Speeding		120
Night Driving		78
Unsafe Operation		95
	TOTAL	502



Verbal Warnings	
Pet Violations (DOL)	405
Entering a Closer Area-Ped in Resource Closure (RC)	87
Ilegal Camping	369
Misc. Alcohol	730
Resource Other	47
Traffic Violations in ORV Areas (TV-ORV)	1140
Traffic Violations on Paved Roads (TV-PR)	611
Vehicle in Safety, Seasonal/Admin ORV Closure (V-ORV)	42
Vehicle in Undesignated area (VUA)	34
Other Violations	309
TOTAL	3774

2010 LE Contacts by Incident Location and Violator's State of Origin

Cape Hatteras National Seashore Violations by Incident Location and Violator's State

Cape Hatteras Na		SPEEDI	NG		
CITATIO	NS		CITATIO	ONS	
BEACH	VA	5	BEACH	VA	3
BEACH	MD	1	BEACH	NC	1
BEACH	NC	1	BEACH	SC	1
BOAT RAMP	VA	1	DAY USE AREA	NC	- 2
CAMPGROUND	VA	3	ROAD	NC	39
ROAD	NC	1	ROAD	VA	25
TOTAL		12	ROAD	PA	15
		-	ROAD	MD	6
DUI			ROAD	SC	3
CITATION	NS		ROAD	TX	3
BEACH	VA	12	ROAD	NJ	2
BEACH	NC	8	ROAD	ОН	2
BEACH	KY	2	ROAD	AL	1
BEACH	PA	2	ROAD	FL	1
BEACH	FL	1	ROAD	IL	1
BEACH	TN	1	ROAD	KY	1
CAMPGROUND	VA	1	ROAD	NV	i
PARKING AREA	VA	2	TOTA		107
ROAD	VA	10			
ROAD	NC	9	SPEEDI	NG	
ROAD	MD	3	WRITTEN WA	TO THE PARTY OF TH	S
ROAD	NY	2	BEACH	IVA	12
TOTAL		53	BEACH	NC	9
	_	-	BEACH	MD	2
NIGHT DRIV	ING		BEACH	IN	1
CITATION	IS		BEACH	KY	1
BEACH	VA	- 9	BEACH	NY	1
BEACH	NC	5	BEACH	PA	1
BEACH	MI	1	ROAD	NC	43
BEACH	NJ	1	ROAD	VA	14
TOTAL	-	16	ROAD	PA	7
			ROAD	ОН	5
NIGHT DRIV	ING		ROAD	MD	4
WRITTEN WAR			ROAD	CA	_
BEACH	VA	36	ROAD	CAN	2
BEACH	NC	16	ROAD	DC	2
BEACH	NJ	7	ROAD	FL	2
BEACH	PA	5	ROAD		2
BEACH	MD	4	ROAD	GA	
BEACH	FL	3	ROAD	NJ	2
BEACH	CO	1	ROAD	CO	1
BEACH	KY	1	ROAD		1
BEACH				CT	1
	MO	1	ROAD	IN	1
BEACH	OH	1	ROAD	NV	1
BEACH	SC	1	ROAD	SC	1
BEACH	TN	1	ROAD	TN	- 1
BEACH	TX	1	ROAD	TX	1

OPEN CONT		
CITATIO	NS	
BEACH	VA	21
BEACH	NC	19
BEACH	KY	2
BEACH	DC	1
BEACH	MD	1
BEACH	NJ	1
BEACH	PA	1
BEACH	TN	-1
PARKING AREA	IL	1
PARKING AREA	MD	1
PARKING AREA	TX	1
PARKING AREA	VA	- 1
RAMP	NC	1
ROAD	VA	17.
ROAD	NC	6
ROAD	PA	5
ROAD	MD	2
ROAD	FL	1
ROAD	NJ	1
ROAD	NY	1
ROAD	SC	1
ROAD	TN	1
SOUNDSIDE	NC	1
TOTA	L	88

OPEN CON	TAINER	
WRITTEN W.	ARNINGS	S
AIRSTRIP	NC	1
BEACH	NC	7
BEACH	VA	2
CONCESSION	MD	1
RAMP	NC	1
ROAD	MD	2
ROAD	VA	1
TOTA	AL	15

UNSAFE OPERA	ATION	S
CITATION	IS	
BEACH	VA	15
BEACH	NC	3
BEACH	FL	2
BEACH	MD	2
BEACH	NJ	2
BEACH	PA	2
BEACH	GA	1
BEACH	IA	1
BEACH	SC	1
CAMPGROUND	NC	1
CAMPGROUND	VA	1
DAY USE AREA	NC	2
OTHER STRUCTUR	NC	1
PARKING AREA	FL	1
PARKING AREA	VA	1
ROAD	VA	- 8
ROAD	NC	7
ROAD '	PA	2
ROAD	MD	1
ROAD	ОН	1
TRAIL	NC	- 1
TOTAL		56

UNSAFE OPER		_
WRITTEN WA		
BEACH	NC	18
BEACH	VA	18
BEACH	PA	3
BEACH	MD	2
BEACH	MI	2
BEACH	AK	1
BEACH	MA	1
BEACH	NM	1
BEACH	NY	1
BEACH	SC	1
BEACH	VT	1
CAMPGROUND	MN	1
PARKING AREA	VA	2
PARKING AREA	NC	1
ROAD	NC	18
ROAD	VA	8
ROAD	PA	4
ROAD	MD	2
ROAD	ОН	2
ROAD	SC	
ROAD	AZ	1
ROAD	CAN	1
ROAD	CT	1
ROAD	DC	1
ROAD	ОК	1
ROAD	TN	1
TOTAL	L	95

2010 LE Contacts by Incident Location and Violator's State of Origin (cont.)

Cape Hatteras National Seashore Violations by Incident Location and Violator's State

ENTERING RES		E
CLOSURE (B	IKD)	
BEACH	NC	- 3
BEACH	VA	4
BEACH	MD	3
BEACH	CA	-1
BEACH	MA	1
BEACH	PA	1
TOTAL		15

ENTERING RE CLOSURE (WRITTEN WA	BIRD)	
BEACH	VA	-
BEACH	MA	:
BEACH	VT	1
BEACH	NC	1
BEACH	PA	1
TOTAL		1

ENTERING RES	OURCE	3
CLOSURE (TU	RTLE)	
BEACH	NC	0
BEACH	MD	1
BEACH	VA	1
TOTAL		

ENTERING RES CLOSURE (TU WRITTEN WAR	RTLE)	7
BEACH	NJ	- 3
TOTAL		1

BEACH	NC	- 8
BEACH	VA	5
BEACH	MD	2
BEACH	KY	- 1
CAMPGROUND	NC	2
DAY USE AREA	NC	1
RAMP	NC	2
SOUNDSIDE	NC	2
SOUNDSIDE	VA	2
SOUNDSIDE	CAN	1
TRAIL	NC	3
TOTA	L	29

OTHER CL	OSURE	
WRITTEN WA	ARNINGS	5
BEACH	VA	- 6
BEACH	MD	5
BEACH	NC	4
BEACH	CAN	2
BEACH	DE	1
BEACH	MI	_ 1
CAMPGROUND	VA	2
CAMPGROUND	FL	1
DAY USE AREA	CAN	1
PARKING AREA	NC	1
RAMP	NC	1
ROAD	NC	4
ROAD	VA	1
SOUNDSIDE	CAN	1
SOUNDSIDE	NC	- 1
SOUNDSIDE	PA	1
TOTA	L	33

PET VIOLATION		
BEACH	INC.	1 7
	NC	0
BEACH	VA	4
BEACH	CT	1
BEACH	SC	1
TOTAL		12

PET VIOLA WRITTEN WA		
BEACH	VA	23
BEACH	NC	22
BEACH	MD	9
BEACH	PA	5
BEACH	CAN	2
BEACH	MA	2
BEACH	NJ	2
BEACH	AL	1
BEACH	NH	1
BEACH	OH	1
BEACH	SC	1
BEACH	WI	1
CAMPGROUND	NC	1
OTHER	VA	- 1
RAMP	NC	2
ROAD	NC	2
ROAD	TN	1
SOUNDSIDE	VA	1
TOTA	L	78

ILLEGAL CA CITATIO		
BEACH	VA	11
BEACH	MI	4
BEACH	NC	2
BEACH	MA	1
CAMPGROUND	NC	1
PARKING AREA	NC	3
PARKING AREA	VA	1
ROAD	GA	1
TOTA	L	24

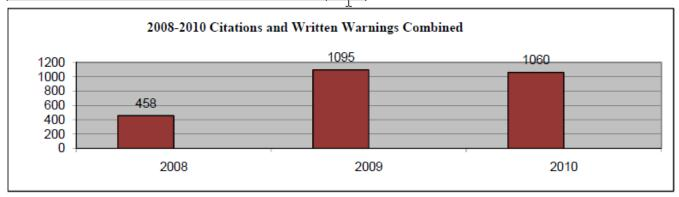
ILLEGAL CAN WRITTEN WAR		;
BEACH	NC	- 6
BEACH	VA	5
BEACH	CAN	4
BEACH	MD	3
CAMPGROUND	VA	2
CAMPGROUND	NC	1
CAMPGROUND	NY	1
DAY USE AREA	ME	1
DAY USE AREA	TN	1
PARKING AREA	VA	7
PARKING AREA	FL	- 4
PARKING AREA	NC	3
PARKING AREA	ОН	2
PARKING AREA	TX	2
PARKING AREA	CT	1
PARKING AREA	NJ	1
PARKING AREA	NV	1
PARKING AREA	NY	1
PARKING AREA	PA	1
ROAD	NC	1
ROAD	OR	- 1
SOUNDSIDE	SWE	1
TOTAL		50

Comparison of Total Citations/Warnings in 2008 - 2010

ENFORCEMENT CAHA 2008-2010 Citations and Written Warnings Combined

The graph represents total Citations and Written Warnings combined for calendar years 2008, 2009, and 2010. Verbal Warnings are not included in this comparison.

Citations and Written Warnings Combined	
2008	458
2009	1095
2010	1060



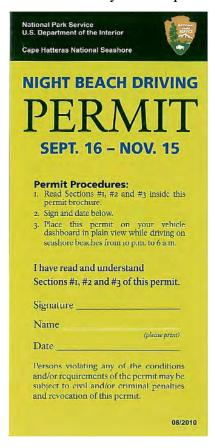
Deliberate Violations of Resource Protection Areas

Paragraph 23 of the Consent Decree, as amended, provides that at all established pre-nesting areas and buffers, if, in the opinion of NPS, a confirmed deliberate act that disturbs or harasses wildlife or vandalizes fencing, nests, or plants, is documented by NPS personnel, the pre-nesting are shall be expanded automatically by 50 meters, then by 100 meters if a second such act occurs, and 500 meters if a third act occurs. In 2010 there were five deliberate violations documented that resulted in automatic expansion of the resource protection area. The incidents were as follows:

Date of Incident	Date of Public Notice	Location of Incident
Thursday, April 22	April 23, 2010	0.8 mile south of Ramp 38
Monday, May 31	June 1, 2010	Ramp 45
Sunday, June 6	June 8, 2010	0.9 mile south of Ramp 4
Monday, June 7	RM Report, June 10, 2010	South Beach – Cape Point pre-nesting
		areas
Thursday, July 1	July 2, 2010	North of Rodanthe Pier (two suspects
		apprehended)


Night Driving Restrictions and Permits

- **September 16 to November 15** A signed Night Beach Driving Permit is required to be visible on the dashboard of vehicles for night driving between the hours of 10 p.m. and 6 a.m. Hard copies of the permit are available at any NPS Visitor Center or Outer Banks Visitors Bureau Welcome Center, as well as local tackle shops and realty offices. Electronic copies are also made available for download on the Park's website: http://www.nps.gov/caha
- November 16 to April 30 Night driving is allowed at all hours. No permit is needed.
- May 1 to September 15 Night driving is prohibited from 10 p.m. until 6 a.m. Signs advising the public of the regulation are posted at all beach access ramps in the Cape Hatteras Seashore. To further advise the visiting public, an electronic message board is placed at the main entrance to the Seashore on Highway 12 that alerts the public to the prohibition of beach driving from 10 p.m. through 6 p.m.
- **Permits issued in 2010** Night time driving permits distributed by Rangers, or tackle shops and visitor contact stations: 7,895. Interpretation reports the total # of "hit counts" for permits on the park website between, 15 September through 15 November 2009, was 1,908. Total number of permits distributed during the Fall of 2010 is 9,803.
- **Night Driving Violations** In 2010 there were 16 citations and 78 written warnings issued for violations of the night driving restriction.
- Early Access Permits for Commercial Fishermen The stipulation and order modifying the consent decree that was approved by the Court on June 4, 2009, paragraph 4, authorized NPS to permit commercial fishermen, who are actively engaged in authorized commercial fishing activity with nets, to operate vehicles on the beach during the hours of 5 a.m. to 6 a.m., subject to terms of a special use permit and in accordance with certain conditions specified in the stipulation. In 2010, no permits for this activity were requested or issued.



Beach Driving and Resource Information

- A brochure was developed in 2008 with the assistance of local ORV and recreational fishing organizations that continues to be used to provide park visitors with information about the rules, regulations, and safety tips concerning off-road vehicle (ORV) beach driving within Cape Hatteras National Seashore. The brochure is available on the Seashore's website and at any NPS Visitor Center or Outer Banks Visitors Bureau Welcome Center, as well as local tackle shops and realty offices. The brochure also provided a detailed map for locating beach access ramps, seasonal closure areas, campgrounds, and other points of interest concerning ORV and beach access.
- NPS prepared and distributed a weekly beach access report from April 1 to November 4, 2010.
- NPS prepared and distributed a weekly resource management report from April 1 to August 25, 2010.
- NPS maintained an interactive GoogleEarth map on the Seashore's website to provide current
 information on the status of access to Seashore beaches. The website address is:
 http://www.nps.gov/caha/planyourvisit/googleearthmap.htm



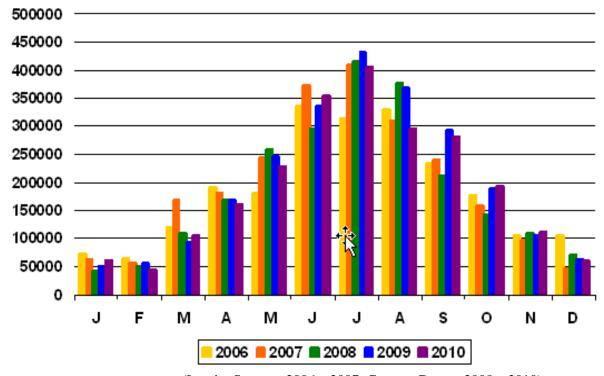
Dates that Popular Sites Closed and Re-opened in 2010

<u>Location</u>	Closed	Re-opened	# Days Closed
Bodie Island Spit	May 9	August 23	106
Cape Point	May 13	July 7/July 21 (ped/ORV) 55/69
Hatteras Inlet "rip"	March 11	July 15	126
North Ocracoke	April 28	August 25	119
South Pt. Ocracoke	April 20	August 27	129

CAHAVisitation in 2010

Month	2010 Total Visitors Per Month	Visitors for Same Month in 2009	Monthly % Comparison to 2009	2010 YTD Visitors	YTD Visitors for Same Month in 2009	YTD % Comparison to 2009
January	61,557	51,546	+19.42%	61,557	51,546	+19.42%
February	44,212	56,032	-21.10%	105,769	107,578	-1.68%
March	106,424	94,677	+12.41%	212,193	202,255	+4.91%
April	161,121	168,247	-4.24%	373,314	370,502	+0.76%
May	229,015	246,315	-7.02%	602,329	616,817	-2.35%
June	354,503	335,232	+5.75%	956,832	952,049	+0.50%
July	405,552	431,772	-6.07%	1,362,383	1,383,820	-1.55%
August	295,925	368,429	-19.68%	1,658,308	1,752,250	-5.36%
September	282,855	293,443	-3.61%	1,941,163	2,045,692	-5.11%
October	193,307	188,710	+2.44%	2,134,470	2,234,402	-4.47%
November	112,962	106,080	+6.49%	2,247,432	2,340,482	-3.98%
December	61,349	63,979	-4.11%	2,308,781	2,404,461	-3.98%
	Dec 2010	Dec 2009	Month of Dec +/-	Year-to-Date 2010	Year-to-Date 2009	Year-to-Date +/-
Grand Total	61,349	63,979	-4.11%	2,308,781	2,404,461	-3.98%

CAHA Visitation by Month 2006 – 2010



(Interim Strategy 2006 – 2007; Consent Decree 2008 – 2010)